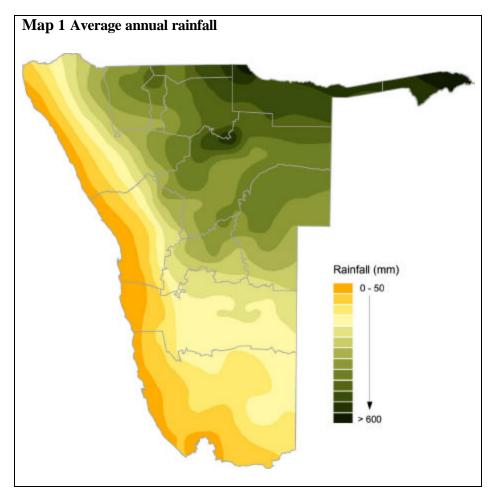
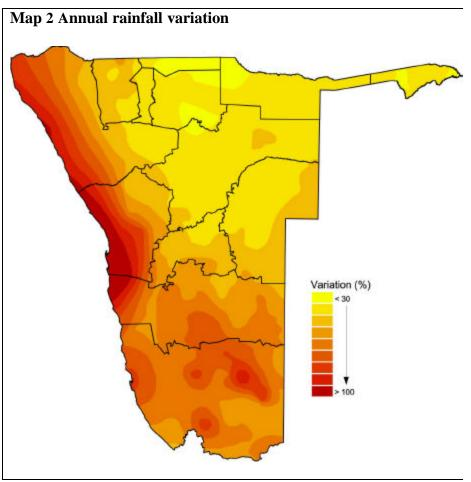
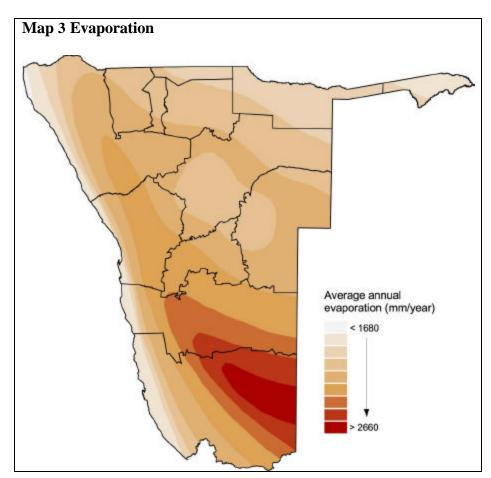
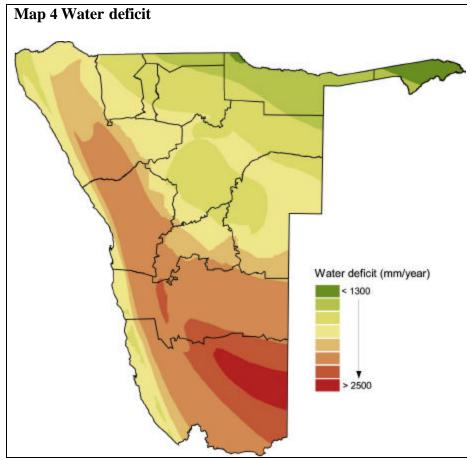
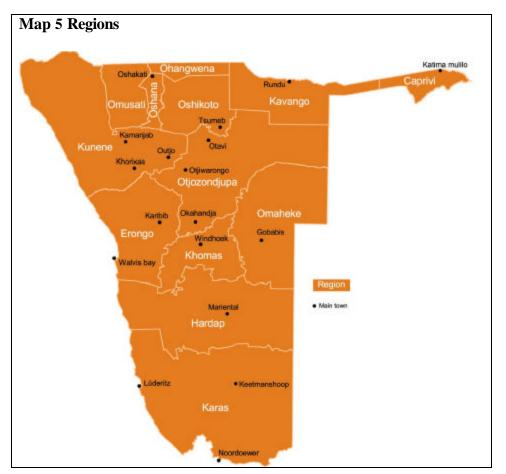
ANNEX F: COUNTRY MAPS

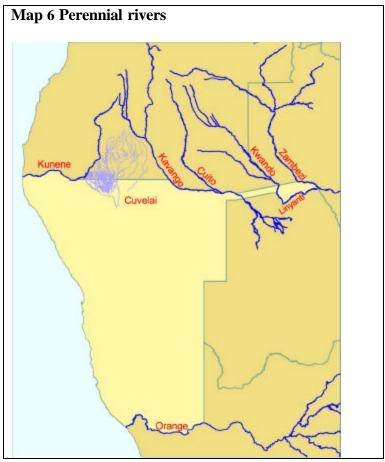


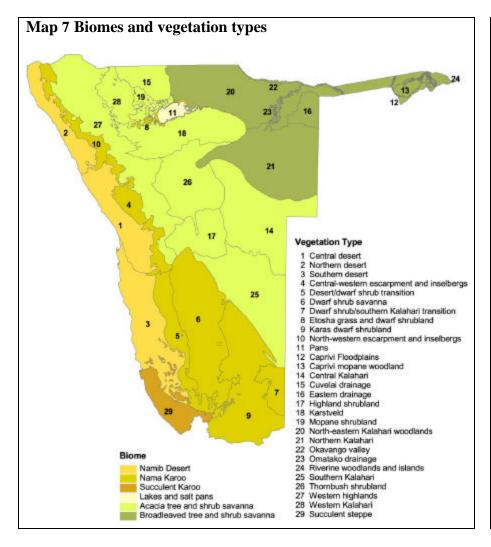


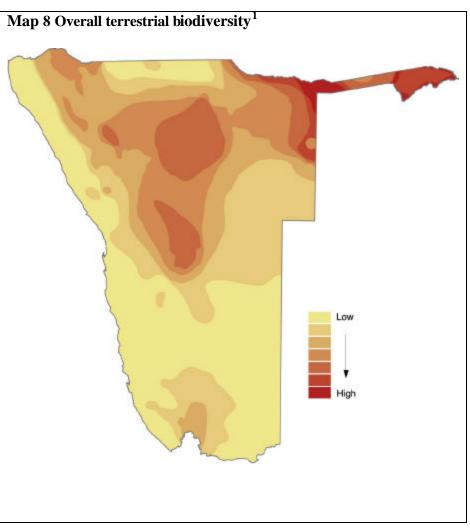




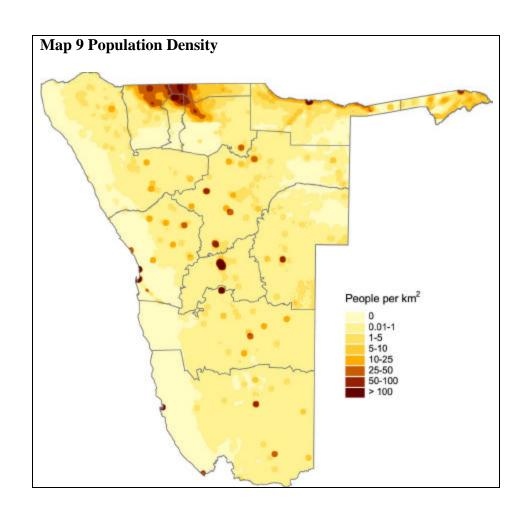


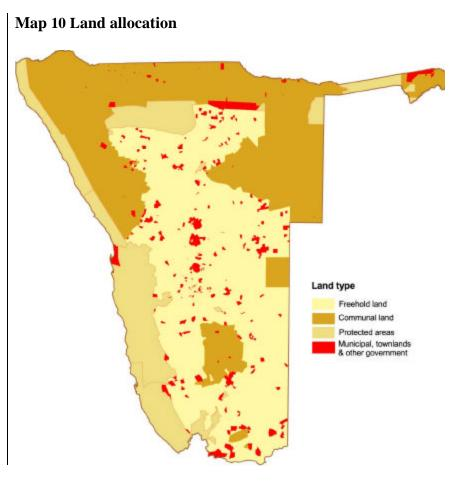


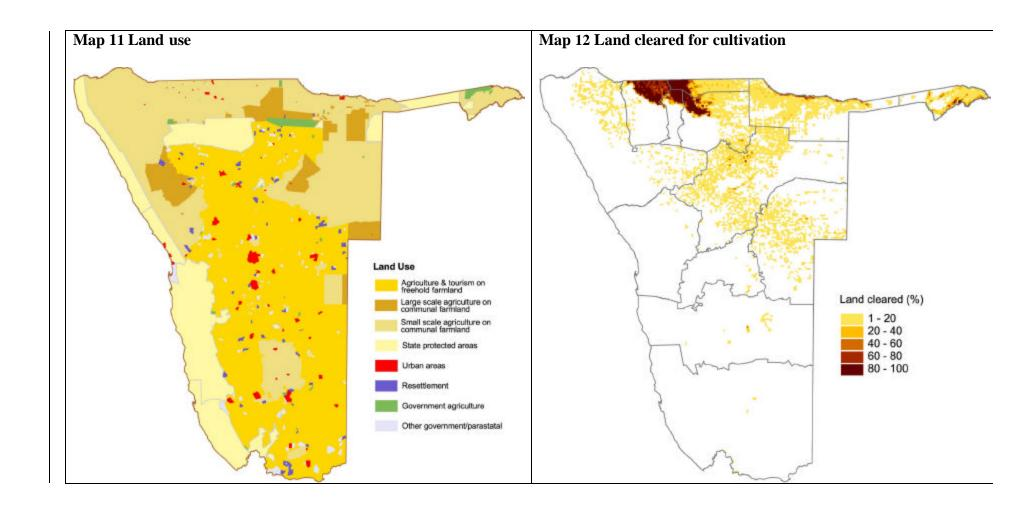


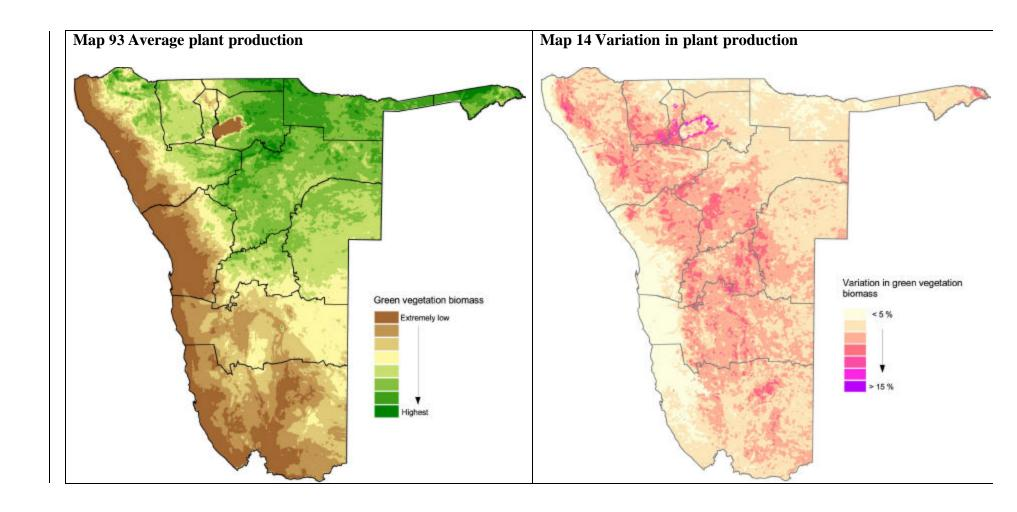


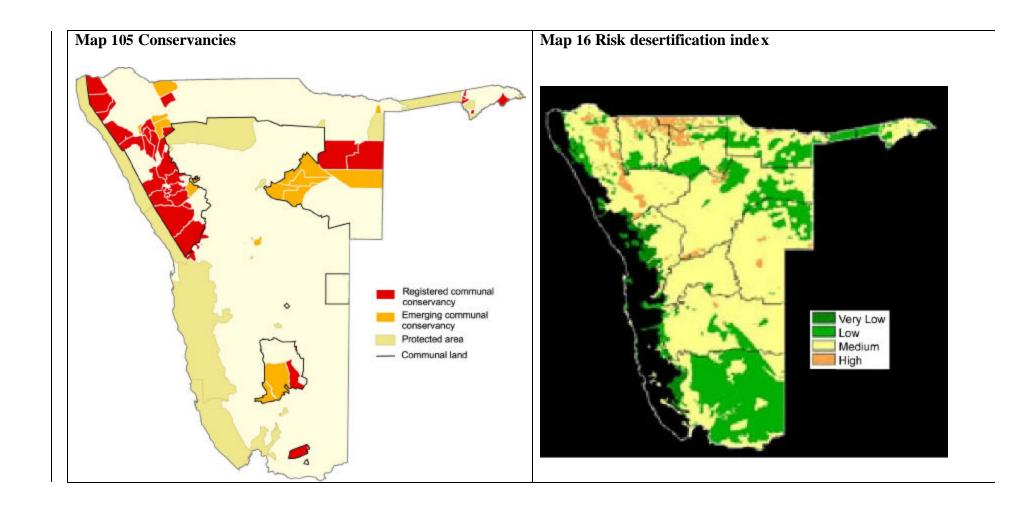
¹ The map provides a synthesis of species richness, obtained by overlapping the areas of highest diversity for three groups: top 3 classes for birds, mammals, reptiles and plants; top 2 classes for scorpions, and top 4 classes for termites.

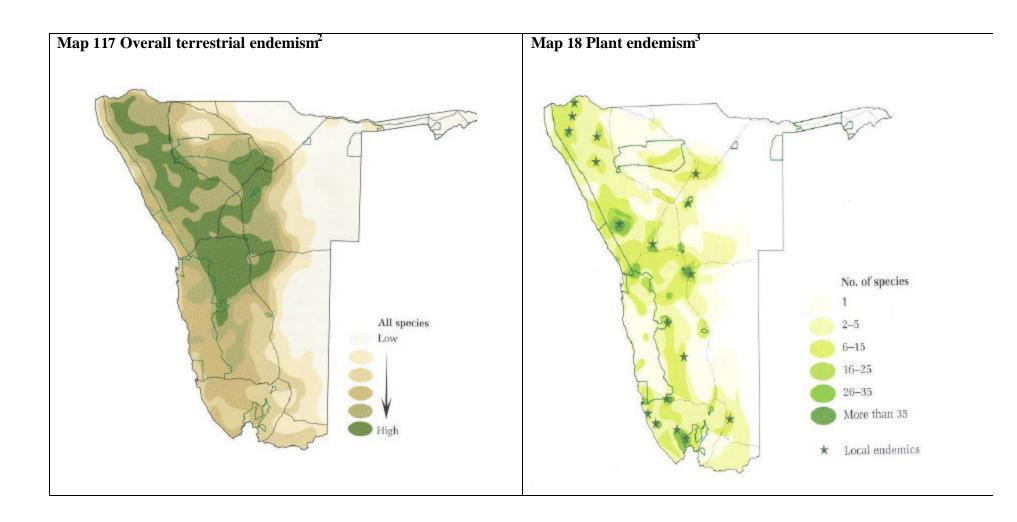












² The map was compiled by determining the proportion of endemic species in each group: plants, reptiles, birds, mammals and scorpions. The index accounts for the number of groups represented and relative abundance.

³ Areas marked with a star sign indicate areas where large numbers of highly localized species are found.